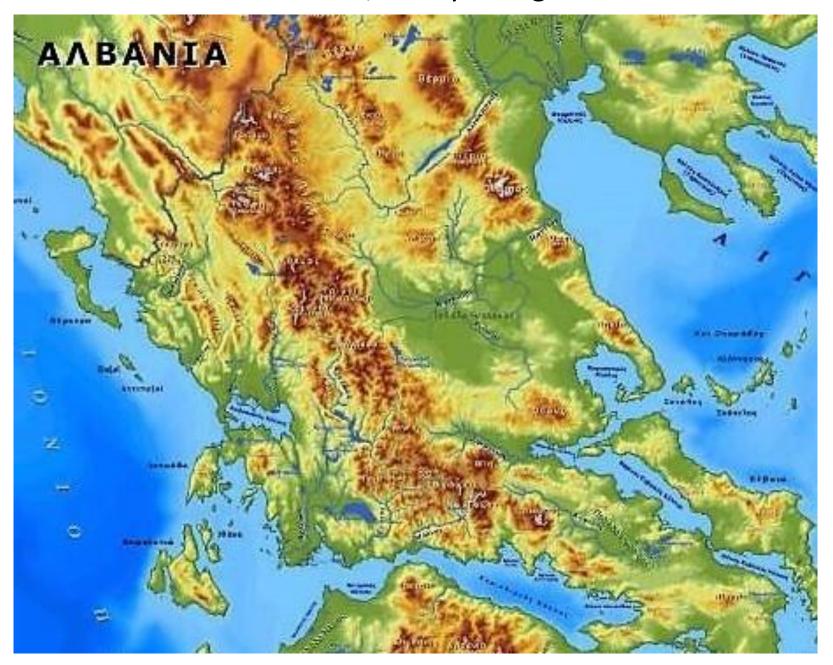
Struggles against dams and river diversions in Northwestern Greece

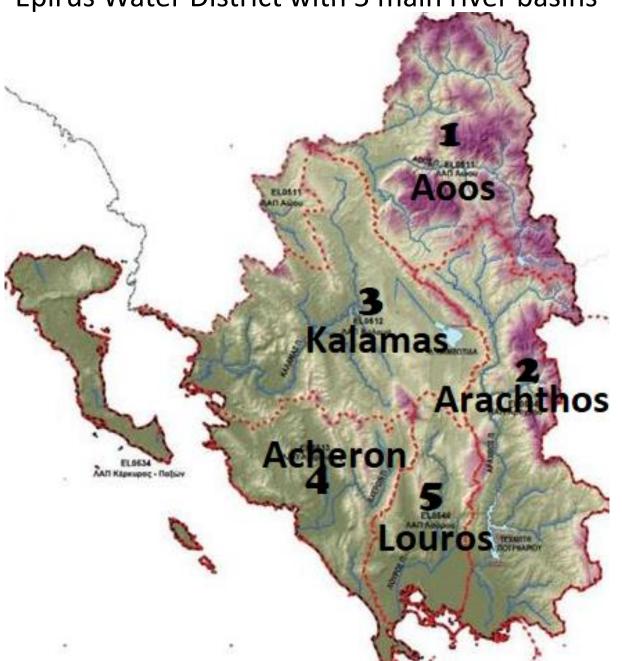
Ioannis Papadimitriou
Ioannina Ecological Organizations Net

1st European Rivers Summit Sarajevo, September 2018

Pindos mountain chain, the hydrologic heart of Greece



Epirus Water District with 5 main river basins



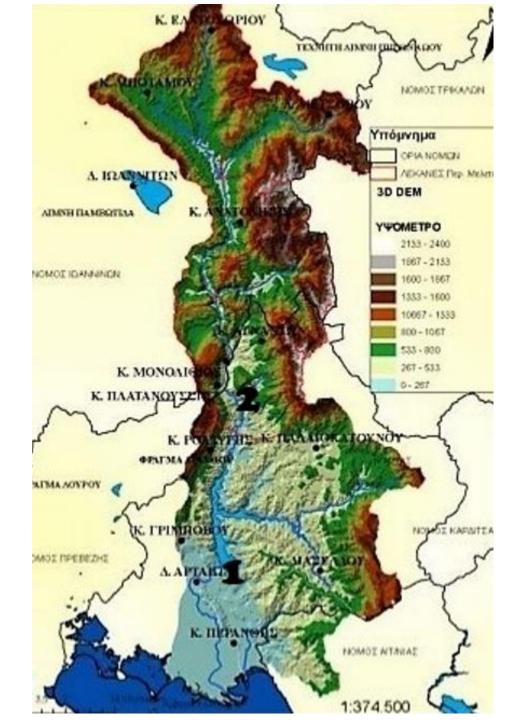
Arachthos river (135 km)



Arachthos river basin

2 : Planned but frustated Agios Nikolaos big dam

1 : Existing Pournari big dam



Sediment deposition in upper part of Pournari reservoir




Manifestation against Agios Nikolaos big dam construction (2006)



Manifestation against Agios Nikolaos big dam (2007)



Lesson learned : One struggle needs symbols – Plaka stone bridge



"We will not allow destruction of Plaka bridge"




Lesson learned: Just one detail can be crucial

One small additional phrase in Regional Spatial Plan, just suggesting no new hp

projects in the area, led to dam cancelling by the Court



Aoos/Vjosa river



Aoos/Vjosa transboundary basin (river length 70 km in Greece, 190 in Albania)



Aoos river greek sub-basin main problems

- 1: Existing big dam in Aoos springs 2: Existing diversion to Arachthos
- 3: Planned diversion from Arkudorema tributary to Pamvotis lake (4)



Manifestation against Aoos diversion (2013)



Many ways to increase people's awareness



Or would you prefer this?



Manifestations against Mesochora dam in Acheloos river (2007 and 2008)





New threats for rivers, new fights

